C Geospatial Information Center

Platform for utilization and dissemination of geospatial information

Association for Promotion of Infrastructure Geospatial Information Distribution



What is the Geospatial Information Center?

eopatial Information Center (GsC) is an organization that supports the effective use and distribution of specialized Geospatial information compiled and maintained by various groups for diverse purposes. We provide a one-stop search system for geospatial data and related information which users require. We also develop projects for creative innovation R&D, data curation and other purposes.

Social Aims of the Geospatial Information Center

Distribution support

Data Trust Bank' for National and Local Governments

- •Supports the free availability of data and data usage through a data depository for National/Local Governments
- ●Consulting services on data utilization for Governments

Research and Development of Geospatial Information

- Develop new methods of data integration, analytics, and utilization through Public-Private-Academic collaboration
- Develop and provide ready-to-use "application packages" for social issues

National and Local Governments, Public Utilities National and Local Companies

Geospatial Information (Data, Application) Distribution Service

- How to perform an online search of various types of geospatial information
- Development of support packages for the resolution of public issues.

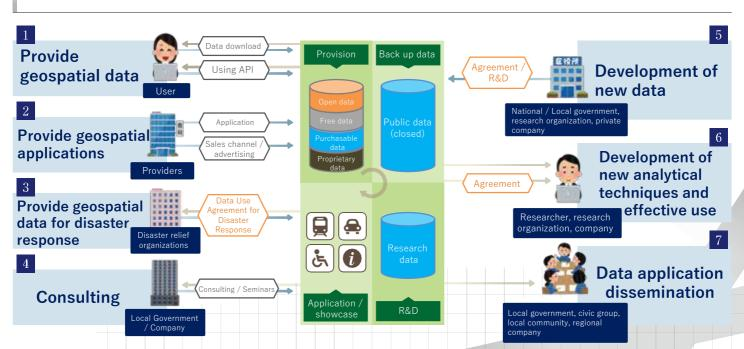
Information Hub for Disaster Response

- Provide geospatial information and hub functions for disaster response to support teams
- Store and archive the accumulated experiences of disaster response.

Geospatial Open Resource Hub

• Support the enhancement and utilization of open geospatial resources (software, data, human resources)

Services Overview




Major Data Examples

Data images

Purchasable company data is available on the GsC

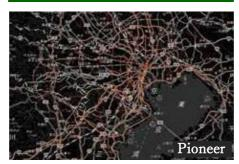
Spot traffic volume data



Real-time disaster information

Providing disaster emergency photographic data (Free Provision) https://www.geospatial.jp/disaster-info/

Walking track record data




Red Relief Image Map digital data



Congestion degree data



good-3D DSM point group data



Geospatial social business models

My City Report Historicinal Estatus Civic collaboration reporting system for the public https://www.mycityreport.jp/



My City Forecast We will be a second of the control of the contro



Cooperation with other sectors

■Comprehensive agreement:

MLIT City Bureau, The University of Tokyo

■ Cooperate agreement in disaster scenarios:

Information use

PASCO CORPORATION/ AERO ASAHI CORPORATION/ AGOOP Corp. / KOKUSAI KOGYO CO.,LTD./ NAVITIME JAPAN Co., Ltd./ ZENRIN Data Com CO., LTD. / and others

Information provision

NIED/ IT DIRT/CRISIS mappers JAPAN/ OSMFJ/OSGeo Foundation/Osaka City University CERD/ GENSAI (Disaster risk reduction) info



Association for Promotion of Infrastructure Geospatial Information Distribution <AIGID>

GsC Website **♦**



Geospatial Information Center

E-mail: office@aigid.jp / PH: +81-3-6455-1845 FAX: +81-3-6455-1846 Address: #304 Yoyogi Ito Royal corpo, 1-10-5 Yoyogi, Shibuya-ku, Tokyo 151-0053, JAPAN

For more information https://geospatial.jp/

